# **Chester Valley Trail West Feasibility Study and Master Plan**







**Public Meeting 3** 

**November 7, 2018** 





## **Agenda**

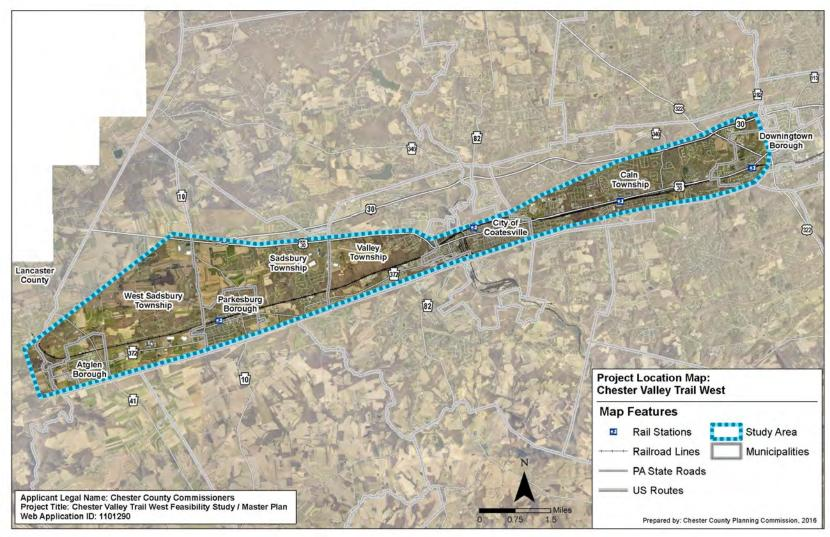
- Brief project overview
- Progress since last meeting
- Review highlights from the draft plan
  - Recommended alignment: trail segments
  - Overall trail master plan
  - Programmatic recommendations
- Questions and comments



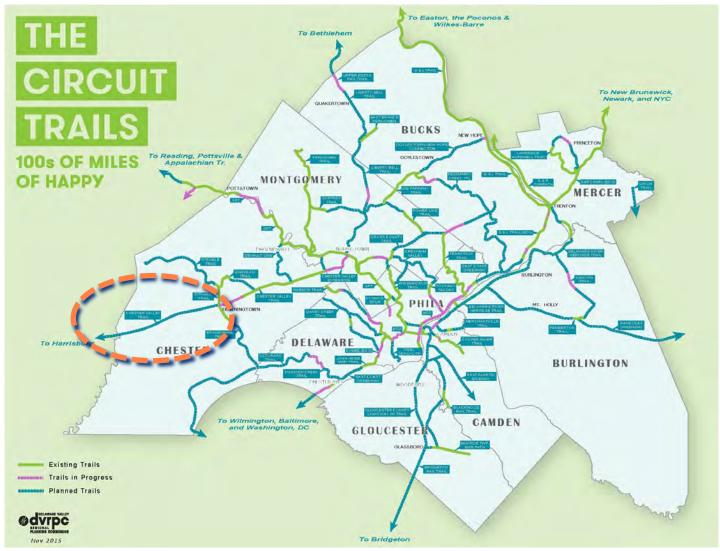
## **Project Schedule**

KEY TASKS		KICKOFF	RESEARCH & ANALYSIS	FEASIBILITY & MASTER PLANNING	FINAL PLAN
	JULY	• steering committee			1
2018 2017	ОСТ.	Committee	<ul><li>public meeting #1</li><li>focus groups</li><li>public survey</li></ul>		
	DEC. JAN.		<ul><li>existing conditions analysis</li><li>develop alignment</li></ul>		
	MARCH		alternatives • steering committee • public meeting #2  Determine Recommended  Alignment	<ul> <li>focus group- operations, safety and maintenance</li> <li>meetings with municipalities</li> <li>draft report</li> <li>steering committee</li> </ul>	ı i
	JUNE				
	SEPT.				
				<ul> <li>public meeting #3</li> <li>Complete Draft Report</li> </ul>	• public comment period
	DEC.				Plan Approval













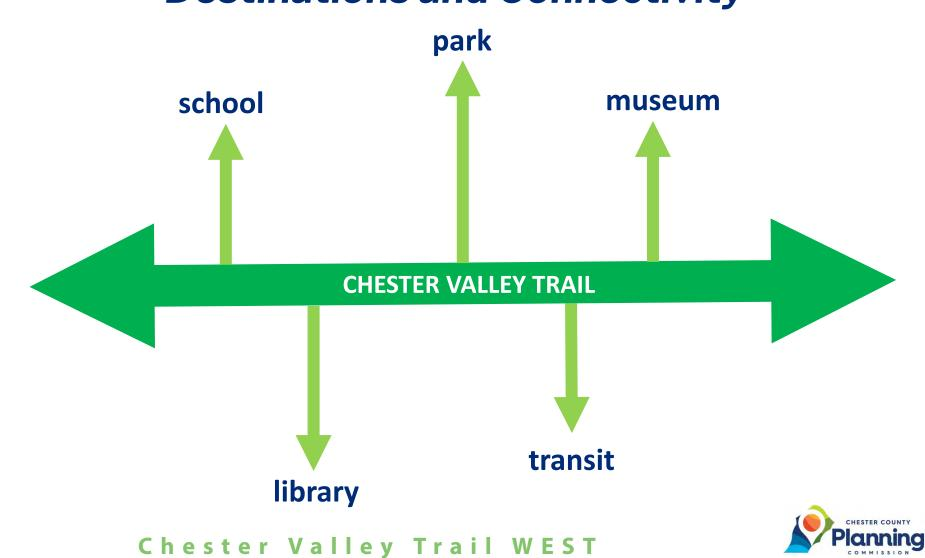


## **Public Engagement**

- Public meetings- +/- 180 attendees
- Focus groups
  - Economic Development
  - Recreation, Fitness and Open Space
  - Historic/Cultural Interpretation
- Meetings with municipalities
- Steering committee meetings
- Outreach events
- Property owner & stakeholder meetings
- Public survey (2,819 responses)



# Determining the Recommended Alignment Destinations and Connectivity



# Determining the Recommended Alignment Destinations and Connectivity

Most popular destinations/connections requested:

- 1. Train Stations
- 2. Shops / Local Businesses
- 3. Schools
- 4. Restaurants
- 5. Downingtown commercial district
- 6. Parks
- 7. Libraries
- 8. Coffee Shops/Cafes



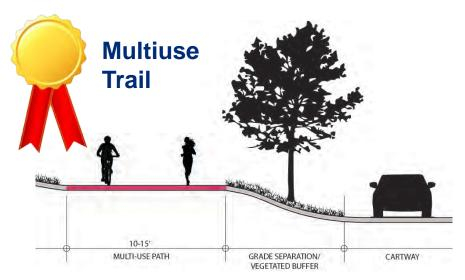
# Determining the Recommended Alignment Alignment Evaluation Factors

- Safety
- Continuity
- Connectivity
- User experience

- Impacts to privatelyowned land
- Environmental and cultural impacts
- Economic development potential



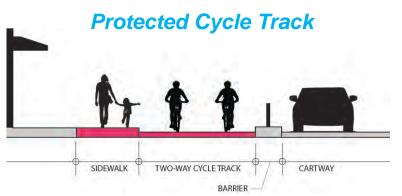
## **Trail Facility Types**



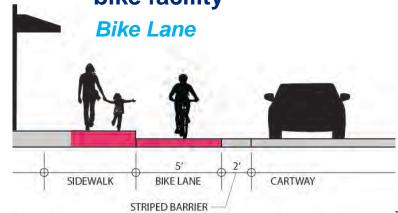
## **Curbless Street**



## Split mode w/ dedicated bike facility



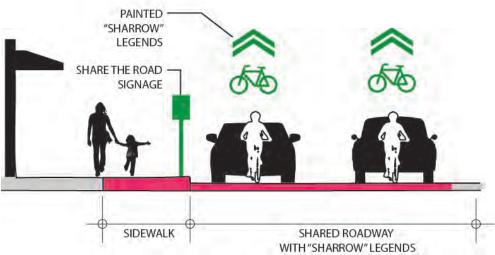
## Split mode w/ dedicated bike facility



## **Trail Facility Types**



Split mode with/without existing sidewalk





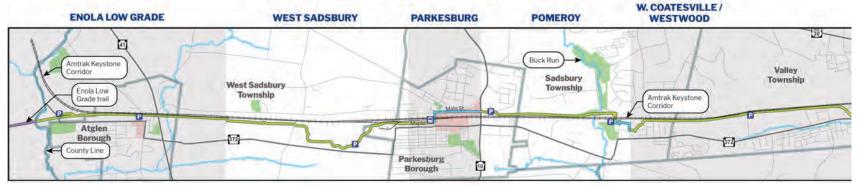
## **Recommended Alignment**

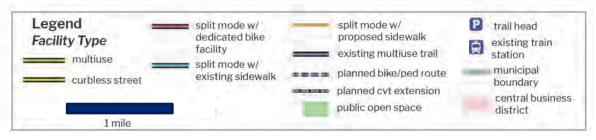
Segment	Total Mileage	Multiuse Mileage
Beaver Creek	2.2	1.8
Caln Township	5.0	3.3
High School Connector	1.7	1.2
Route 30	1.7	-
West Coatesville/ Westwood	3.6	2.4
Pomeroy	1.7	1.4
Parkesburg	0.8	-
West Sadsbury	2.1	2.1
Enola Low Grade	1.8	1.8
TOTAL	20.6	14.0



## **Recommended Alignment**









#### Recommended Alignment - Beaver Creek Segment

Length: 2.1 miles

**Location:** Downingtown Borough and Caln Township

**Ownership/Operation:**Downingtown Borough,

Chester County

**Impacted Landowners:** 6

**Estimate of Probable Cost:** 

\$4.5 million

#### **Facility Types:**

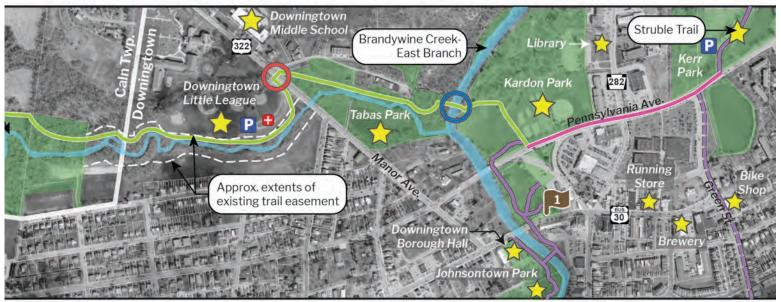
Split mode with dedicated bike facility — 0.3 miles Multiuse Trail — 1.8 miles

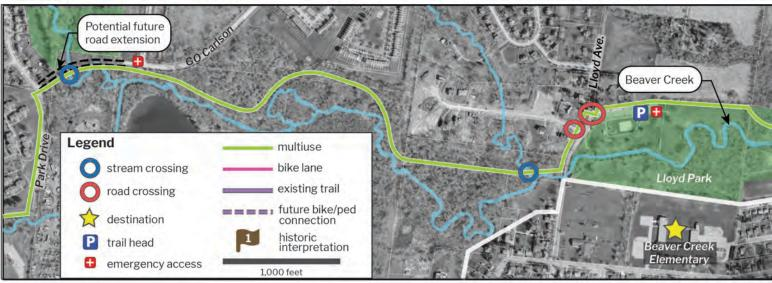
#### **Right of Way Status:**

Public — 0.3 miles
Public Park property — 0.8 miles
Existing trail easement — 0.4 miles
Private property — 0.7 miles




### Recommended Alignment - Beaver Creek Segment








### Recommended Alignment - Beaver Creek Segment



**Pennsylvania Avenue** 



**Beaver Creek** 



#### Recommended Alignment - Caln Twp. Segment

**Length:** 5.0 miles

**Location:** Caln Township

**Ownership/Operation:** 

Chester County, Caln

Township

**Impacted Landowners:** 8

**Estimate of Probable Cost:** 

\$10 million

**Facility Types:** 

Multiuse Trail — 3.3 miles

Split mode w/ dedicated

bike facility — 0.1 miles

Split mode w/ existing

sidewalk — 0.3 miles

Split mode w/ proposed

sidewalk — 1.0 miles

Curbless street — 0.3 miles

**Right-of-Way Status:** 

Public right-of-way or

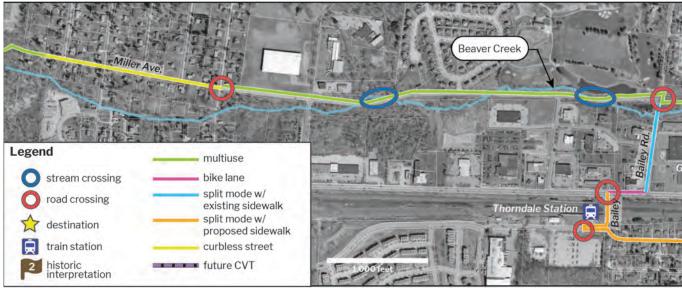
publicly owned land — 4.5 miles

Private property — 0.5 miles




### Recommended Alignment - Caln Twp. Segment







### Recommended Alignment - Caln Twp. Segment





Bicycle and Pedestrian access under Amtrak corridor





#### **Recommended Alignment – High School Connector**

**Length:** 1.7 miles

Facility Types:

Location: Caln Township,

City of Coatesville

Ownership/Operation: Caln Township, City of Coatesville

**Impacted Landowners:** 5

**Estimate of Probable Cost:** 

\$4.1 million

Multiuse Trail 1.2 miles

Split mode w/ existing

sidewalk 0.4 miles

Split mode w/ proposed

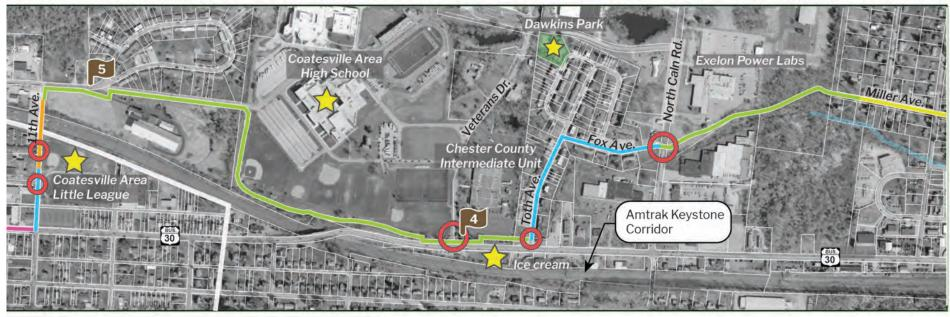
sidewalk 0.1 miles

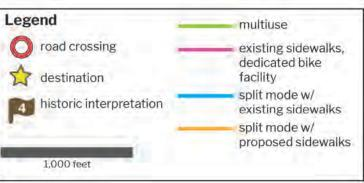
**Right-of-Way Status:** 

Public right-of-way — 0.5 miles Coatesville Area SD — 0.4 miles Private property 0.8 miles



#### Recommended Alignment - High School Connector







#### **Recommended Alignment – High School Connector**



**Coatesville HS athletic fields** 



**Coatesville HS athletic fields** 



#### Recommended Alignment - Route 30 Segment

**Length:** 1.7 miles

**Location:** City of Coatesville

**Ownership/Operation:** 

City of Coatesville

**Impacted Landowners:** 0

**Estimate of Probable Cost:** 

\$190,000

**Facility Types:** 

Split mode w/ dedicated

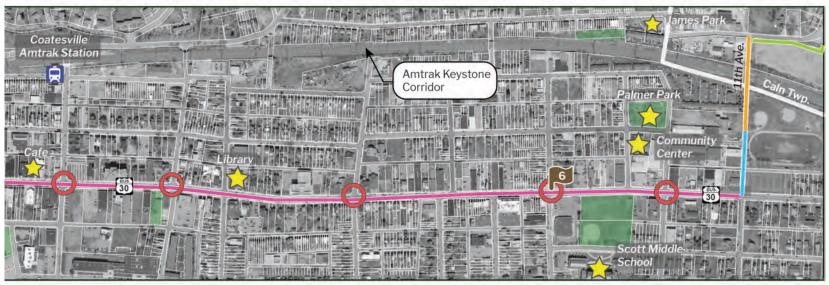
bike facility — 1.7 miles

**Right-of-Way Status:** 

Public right-of-way — 1.7 miles



#### Recommended Alignment - Route 30







#### **Recommended Alignment – Route 30**



**Route 30 existing conditions** 



**Long-term recommendation- protected cycle track** 



#### Recommended Alignment - West Coatesville/Westwood

**Length:** 3.6 miles

**Location:** City of Coatesville, Valley Twp., Sadsbury Twp.

Ownership/Operation:
City of Coatesville, Valley
Twp., Chester County

**Impacted Landowners:** 5

**Estimate of Probable Cost:** \$4.3 million

#### **Facility Types:**

Multiuse Trail 2.4 miles

Split mode w/ existing

sidewalk 1.0 miles

Split mode w/ proposed

sidewalk 0.2 miles

#### **Right-of-Way Status:**

Public right-of-way — 1.2 miles
Private property — 2.4 miles



#### Recommended Alignment - West Coatesville/Westwood







#### Recommended Alignment - West Coatesville/Westwood



**Charles St.** 



Former rail corridor



#### Recommended Alignment - Pomeroy Segment

**Length:** 1.7 miles

**Location:** Sadsbury Twp.,

Parkesburg Borough

**Ownership/Operation:** 

Sadsbury Twp., Chester

County

**Impacted Landowners:** 3

**Estimate of Probable Cost:** 

\$3.0 million

**Facility Types:** 

Multiuse Trail — 1.4 miles

Split mode w/ existing

sidewalk — 0.1 miles

Split mode w/ proposed

sidewalk — 0.2 miles

**Right-of-Way Status:** 

Public right-of-way — 0.3 miles

Township property — 0.4 miles

Private property — 1.0 miles




#### **Recommended Alignment – Pomeroy**





#### **Recommended Alignment - Pomeroy**



Old Wilmington Rd. underpass @ Amtrak corridor



**Sadsbury Twp. Property- existing access path** 



#### Recommended Alignment - Parkesburg Segment

**Length:** 0.8 miles

**Location:** Parkesburg

Borough

**Ownership/Operation:** 

Parkesburg Borough

**Impacted Landowners:** 0

**Estimate of Probable Cost:** 

\$1.5 million

**Facility Types:** 

Split mode w/ existing — 0.5 miles

sidewalk

Curbless Street — 0.3 miles


**Right-of-Way Status:** 

Public right-of-way — 0.8 miles



#### Recommended Alignment - Parkesburg







### Recommended Alignment - Parkesburg





#### Recommended Alignment - West Sadsbury Segment

**Length:** 2.1 miles

**Location:** Parkesburg Borough, West Sadsbury Twp.

**Ownership/Operation:** 

**Chester County** 

**Impacted Landowners:** 6

**Estimate of Probable Cost:** 

\$4.7 million

**Facility Types:** 

Multiuse Trail — 2.1 miles

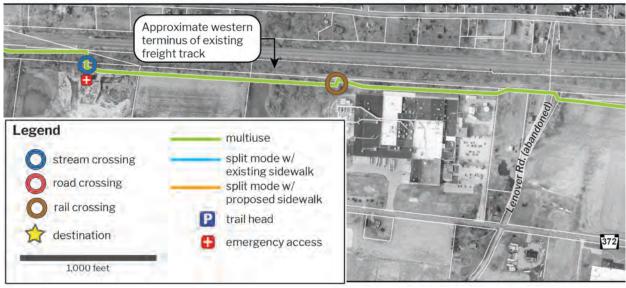
**Right-of-Way Status:** 

Public right-of-way (paper street) — 0.1 miles
Private Property — 2.0 miles



#### **Recommended Alignment - West Sadsbury**







#### Recommended Alignment - Enola Low Grade Segment

Length: 1.8 miles

**Location:** West Sadsbury

Twp., Atglen Borough

**Ownership/Operation:** 

**Chester County** 

**Impacted Landowners: 2** 

**Estimate of Probable Cost:** 

\$4.0 million

**Facility Types:** 

Multiuse Trail — 1.8 miles

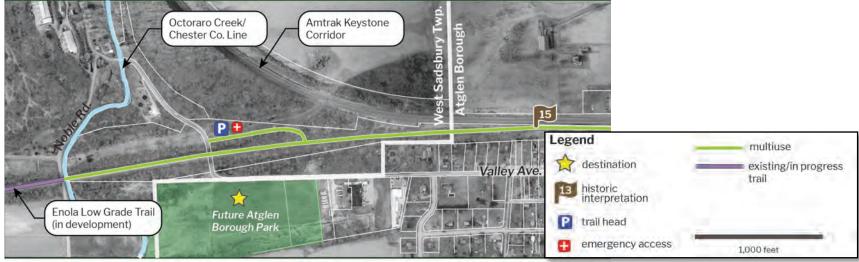
**Right-of-Way Status:** 

Private Property — 1.8 miles



#### Recommended Alignment - Enola Low Grade







#### Recommended Alignment - Enola Low Grade



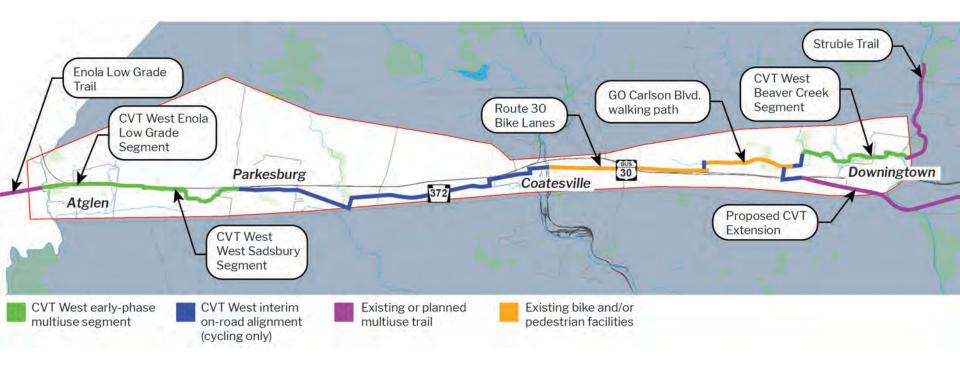
Trail travelling parallel to potential future SEPTA track



Trail improvements along the Enola Low Grade corridor



# **Phasing**





## **Operations**

- Ownership, patrol & maintenance of on-road vs. off-road segments
- Safety
  - Crime prevention through environmental design
  - Augmented patrol
  - Volunteer "Trail Ambassadors"
  - Trail hours
  - Emergency access



## Costs

Segment	Mileage	Development Cost
Beaver Creek	2.2	\$4.6 million
Caln Township	5.0	\$10 million
High School Connector	1.7	\$4.1 million
Route 30	1.7	\$190,000
West Coatesville/ Westwood	3.6	\$4.3 million
Pomeroy	1.7	\$3.0 million
Parkesburg	0.8	\$1.5 million
West Sadsbury	2.1	\$4.7 million
Enola Low Grade	1.8	\$4.0 million
TOTAL	20.6	\$36.4 million



**Parkesburg Library** 

**Courtyard Marriott** 

**Octorara Schools** 

**Thorndale Park-n-Ride** 

Rainbow Elementary Coatesville Amtrak station

**Businesses along Lincoln Highway** 

**Beaver Creek Elementary** 

**Christiana Borough** 

Sadsbury Woods Preserve

Stottsville Inn

The Point

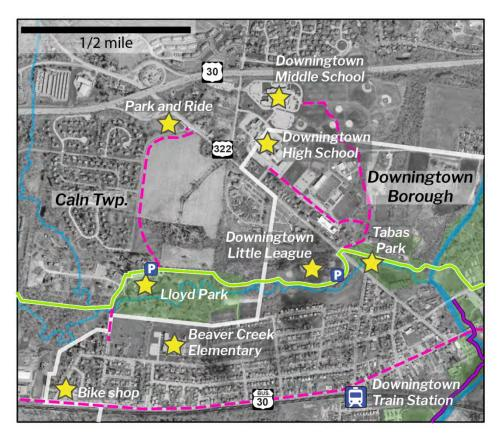
Wolf's Hollow Park

Walmart shopping center

Minch Park

**Downingtown schools** 



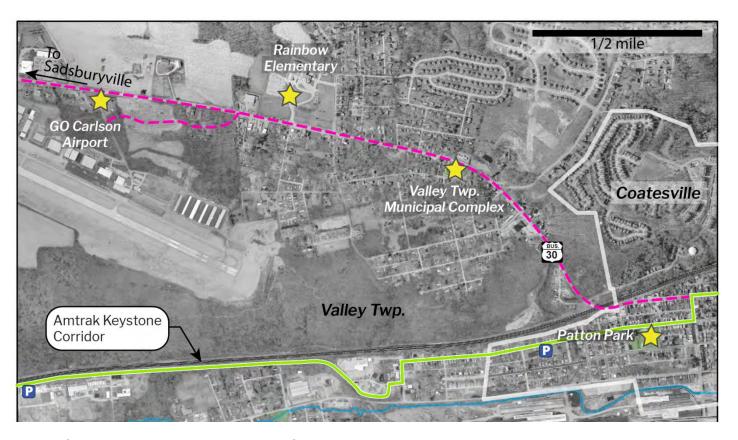


Above: Downingtown Schools connection

**Right:** Coatesville connections

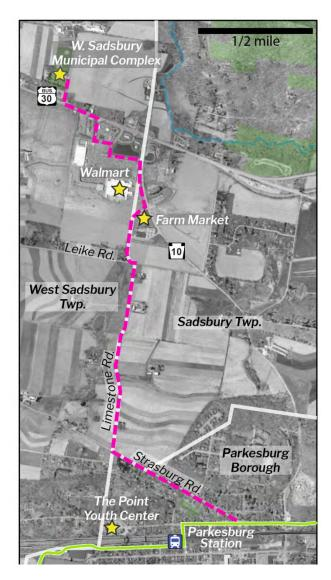


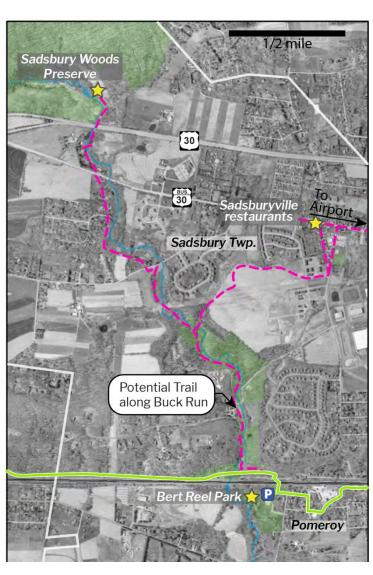




**Business Route 30 connections** 



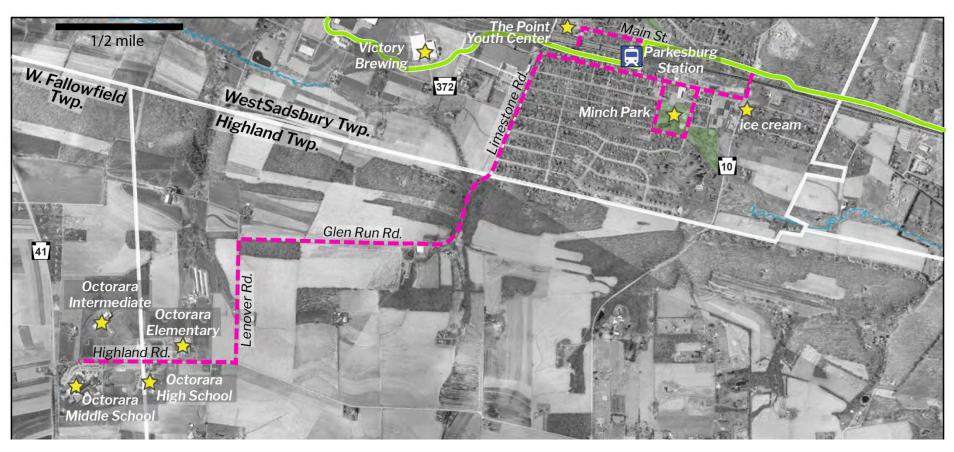




Far Left: Route 10 & Route 30 connection

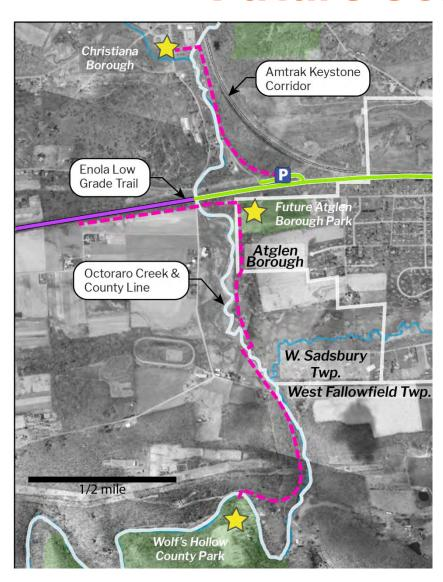
**Left:** Sadsburyville connections





**Octorara Schools connection** 





**Atglen Connections** 



# **Interim On-Road Alignment**



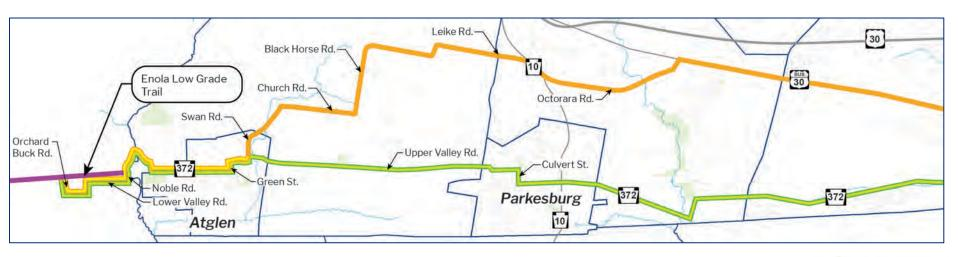






# **Interim On-Road Alignment**







# **Next Steps**

Т	KEY ASKS	KICKOFF	RESEARCH & ANALYSIS	FEASIBILITY & MASTER PLANNING	FINAL PLAN
	JULY	• steering committee			
2017	OCT.		<ul> <li>public meeting #1</li> <li>focus groups</li> <li>public survey</li> <li>existing conditions analysis</li> <li>develop alignment alternatives</li> <li>steering committee</li> <li>public meeting #2</li> <li>Determine Recommended Alignment</li> </ul>		
2018	JAN.				
	MARCH			<ul> <li>focus group- operations, safety and maintenance</li> <li>meetings with municipalities</li> <li>draft report</li> <li>steering committee</li> </ul>	
	JUNE				
	SEPT.			• public meeting #3	• public comment
	DEC.			Complete Draft Report	period Plan Approval



# Thank you!

**Rachael Griffith** 

Trails and Open Space Planner, Chester County Planning Commission

rgriffith@chesco.org 610.344.6285

# Download and comment on the draft report:

http://www.chescoplanning.org/transportation/cvtw.cfm

